

PUBLIC MEETING AGENDA

Transportation Commission

MEETING DATE

Tuesday, September 13, 2022 at 7:30 a.m.

MEETING LOCATIONS

Join Via Cisco Webex

https://tempe.webex.com/tempe/onstage/g.php?MTID=e48c49a47962e4a6ea58b50e5a8e65092

Event password: 2RBfap48JJk United States Toll+1-408-418-9388

Access Code/Event Number: 2481 609 4856

AND

Tempe Transportation Center Don Cassano Community Room 200 E. Fifth Street, 2nd floor Tempe, Arizona, 85281

AGENDA ITEM	PRESENTER	ACTION or INFORMATION					
1. Public Appearances The Transportation Commission welcomes public comment for items listed on this agenda. There is a three-minute time limit per citizen.	JC Porter, Commission Chair	Information					
2. Approval of Meeting Minutes The Commission will be asked to review and approve meeting minutes from the August 9, 2022 meeting.	JC Porter, Commission Chair	Action					
3. EV Ready Code Development Staff will provide an update on Tempe's efforts to amend building codes to make new buildings electric vehicle ready.	Brianne Fisher and Maddie McConville, Sustainability Department	Information					
4. Ash/University Intersection & 1 st /Ash/Rio Roundabout Traffic Data Counts Update Staff will present traffic data related to the Ash/University Intersection & 1 st /Ash/Rio Roundabout.	Cathy Hollow, Engineering & Transportation Department	Information					
5. Crosswalk Signal Countdown & Signal Detection for Bicycles Staff will provide information about Crosswalk Signal Countdown & Signal Detection for Bicycles.	Cathy Hollow, Engineering & Transportation Department	Information					
6. Department & Regional Transportation Updates Staff and commission members will provide information on relevant meetings and events.	Engineering & Transportation Department Staff and Transportation Commissioners	Information					

7. Future Agenda Items	JC Porter,	Information
Commission may request future agenda items.	Commission Chair	

According to the Arizona Open Meeting Law, the Transportation Commission may only discuss matters listed on the agenda. The city of Tempe endeavors to make all public meetings accessible to persons with disabilities. With 48 hours advance notice, special assistance is available at public meetings for sight and/or hearing-impaired persons. Please call 350-4311 (voice) or for Relay Users: 711 to request an accommodation to participate in a public meeting.



Minutes City of Tempe Meeting of the Transportation Commission August 9, 2022

Minutes of the meeting of Tempe Transportation Commission held on Tuesday, August 9, 2022 at 7:30 a.m. via Cisco Webex and at the Tempe Transportation Center located at 200 E. Fifth Street, Tempe AZ 85281.

(MEMBERS) Present:

Jeremy Browning
Susan Conklu
David A. King
Brian Fellows
Amanda Nelson
Alana Chavez Langdon
Bobbie Cassano
JC Porter
Bobbie Cassano
Peter Schelstraete
John Christoph
David Sokolowski

(MEMBERS) Absent:

Dawn Hocking Alice Bimrose Paul Hubbell

City Staff Present:

Shelly Seyler, Deputy Engineering & Transportation Director Robert Yabes, Principal Planner
Chase Walman, Senior Transportation Planner
Tony Belleau, Transportation Planner
Sue Taaffe, Senior Management Assistant
Eric Iwersen, Interim Sustainability & Resilience Director
Shauna Warner, Neighborhood Program Manager
Keith Burke, Deputy City Manager

Laura Kajfez, Neighborhood Services Specialist Able Gunn, Transportation Financial Analyst Sam Stevenson, Interim Transit Manager Bonnie Richardson, Principal Planner TaiAnna Yee, Public Information Officer Jill Bushbacher, Econ. Dev. Program Manager Cathy Hollow, City Traffic Engineer German Piedrahita, Senior Civil Engineer

Guests Present:

Hillary Foose Helen Romesburg Alexis Kinsey Ray Carranza Amy McNamara

Commission Chair JC Porter called the meeting to order at 7:31 a.m.

Agenda Item 1 – Public Appearances

None

Agenda Item 2 – Minutes

JC Porter introduced the minutes of the May 10, 2022 meeting of the Transportation Commission and asked for a motion for approval.

Motion: Commissioner Brian Fellows **Second:** Commissioner David Sokolowski

Decision: Approved by Commissioners

Jeremy BrowningPam GoronkinSusan ConkluDavid A. KingBrian FellowsAmanda NelsonBobbie CassanoJC Porter

David Sokolowski Peter Schelstraete

Agenda Item 3 – Smith Road Improvements Apache to University

Jill Bushbacher and Ray Carranza made a presentation about the Smith Road Project. Topics included:

- Project area
- Purpose
- Background
- Meeting 1 recap
- Existing conditions
- 15% design conditions
- Next steps

Discussion included shade, low impact development, green water runoff, Smith/Rio Salado intersection, traffic calming for Escalante neighborhood, and lighting.

Agenda Item 4 - Bus Operations RFP

Sam Stevenson made a presentation about the bus operations request for proposals. Topics included:

- Transit program overview
- Chronology of bus service in Tempe
- Transit Investment Study key findings
- Next steps

Discussion included vendor incentives, control of local services, peer cities, transfers from city operated service to fixed route, farebox revenue, number of metrics and the benefit vs. risk of contracting service directly with the vendor.

Agenda Item 5 – Downtown Neighborhood Transportation Safety Plan

German Piedrahita made a presentation about the Downtown Neighborhood Transportation Safety Plan. Topics included:

- Project overview
- Explanation of data collection/methodology
- Findings: speed, volume
- Impacts by device
- Summary of public input
- Explanation of alternatives
- Voting rules & procedures
- Next steps

Discussion included ability for bicyclists and pedestrians to travel easily through devices, star diverters, and public comment process.

Agenda Item 6 – Upcoming Transportation Public Meetings & Announcements

Shelly Seyler introduced Keith Burke as the new Deputy City Manager.

Brian Fellows stated that the City of Phoenix received FHWA funds to travel to Tucson to look at bicycle and pedestrian facilities.

Agenda Item 7 - Future Agenda Items

The following future agenda items have been previously identified by the Commission or staff:

- September 13
 - Ash/University Intersection & 1st/Ash/Rio Roundabout Traffic Data Counts Update
 - Crosswalk Signal Countdown & Signal Detection for Bicycles
- October 11
 - Grand Canal MUP
 - o Annual Report
 - Transit Security Update FY 21/22
- November 8
 - Annual Report
 - Transportation Survey Results
 - o ADA Transition Plan and recently completed ADA facilities
 - Speed reduction, compliance, and tickets issued near "35 mph only when lights flashing" devices
- December 13
- January 10
 - Commission Business
 - Streetcar Update
 - North/South Rail Spur MUP
- February 14
- March 14
- April 11
- May 9
- June 13
- July 11
- TBD: Bike Bait (once program resumes)
- TBD: Personal Delivery Devices
- TBD: Crime Prevention Through Environmental Design

The next meeting is scheduled for September 13, 2022. The meeting was adjourned 8:56 a.m.

Prepared by: Sue Taaffe Reviewed by: Shelly Seyler



Transportation Commission

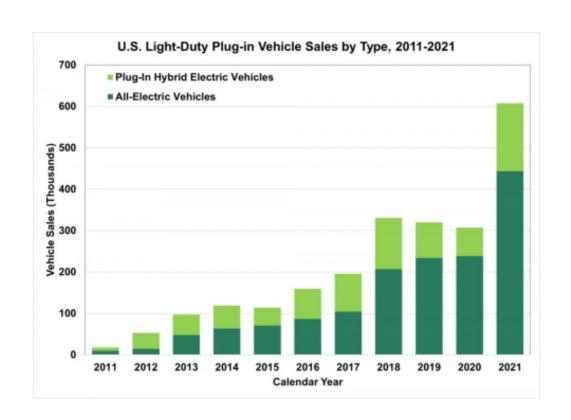
Tuesday, September 13





National & Local Trends – Federal

- President Biden has set an ambitious target of 50% of all new vehicles sold in the U.S be zeroemissions vehicles by 2030
 - \$5 Billion dollar plan to build EV Charging Network
 - Inflation Reduction Act Tax Credits
- EV sales grew by 85% from 2020 to 2021





State Trends – Companies Located in Arizona

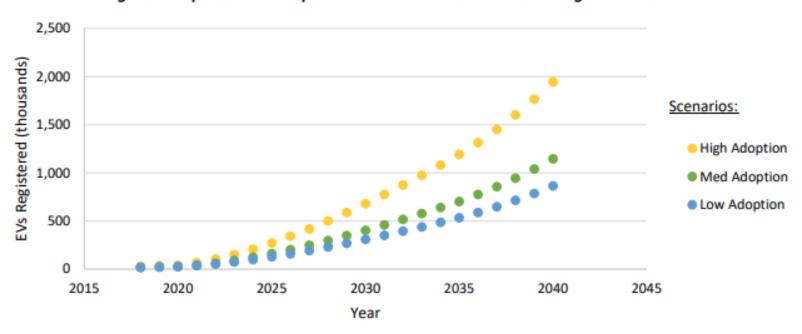
- Zero Electric Vehicles
- Nikola Motor
- Electra Meccanica
- Lucid Motors
- Local Motors
- ChargePoint
- Li-Cycle
- Kore Power



Statewide Planning



Figure 9: Expected EV Adoption in Arizona 2020-2040 Total Registrations



Regional and Local Planning



Regional Planning Efforts

- MAG received direction to work on regional planning for EV adoption and EVSE investment.
- MAG RFP for "Readiness Strategic Plan"
- Maricopa County Air Quality developing "data-tool"
- Sustainable Cities Network (ASU)
 Grant Proposal for IIJA Funding

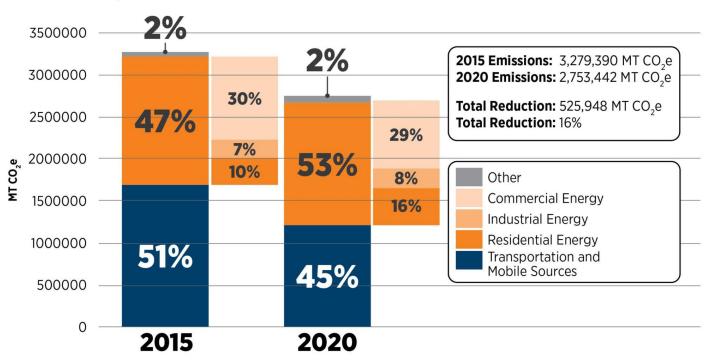
Local Planning

- City of Phoenix EV Roadmap
- City of Tucson building code adoption
- City of Mesa RFP Community EV Master Plan
- City of Tempe Electric Tempe Expo and Stakeholder Meetings



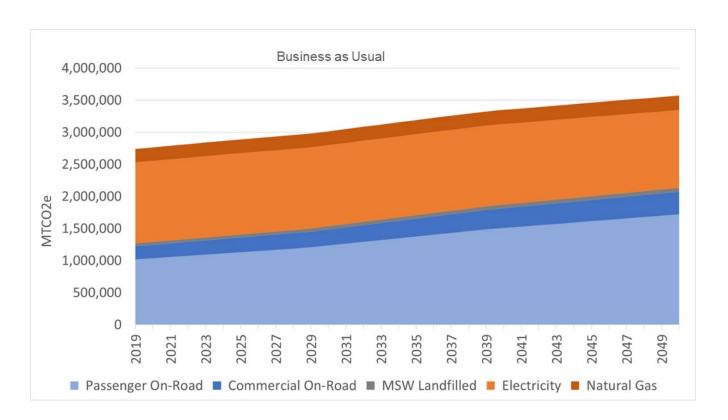


Community GHG Emissions





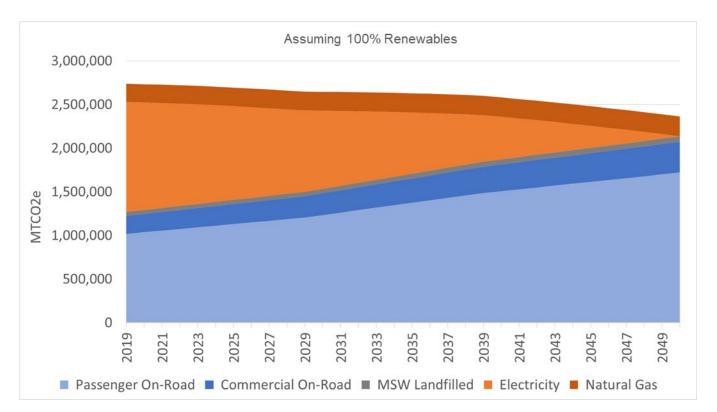
Tempe Community GHG Emissions - Business As Usual



Without local action over 3.5 million metric tons of GHG emissions in 2050



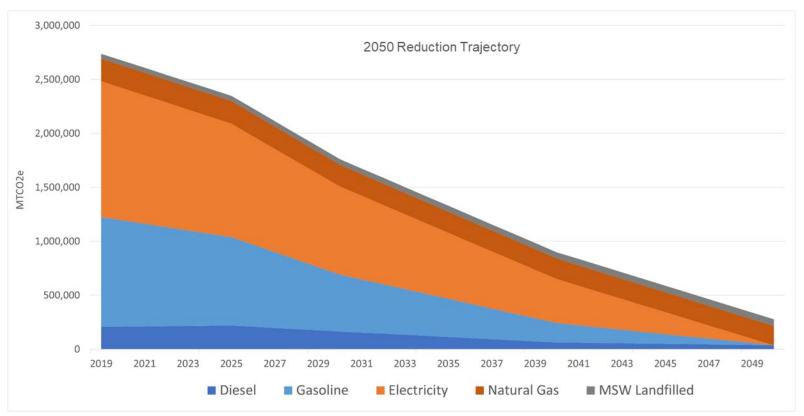
Business As Usual with Renewable Energy



Tempe's community will produce 2.3 million metric tons of GHG emissions in 2050.







Levels of EV Readiness



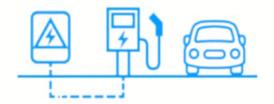
EV READINESS



EV Capable



EV Ready



EV Installed

Code Language Development



Use Type

- Single family
- Multi-family
 - Office
 - Retail

Level of EV Readiness

- EV Capable
 - EV Ready
- EV Installed

Appropriate Percentage Required





National & Local Trends – Spectrum of EV Policy

Municipality	State	Year Adopted	Location	Single-family	Multi-family	Commercial
<u>Sedona</u>	AZ	2019	IECC Appendix (2018)	1 EV-Capable space per dwelling unit	-	5% EV-Capable
<u>Flagstaff</u>	AZ	2019	IECC Appendix (2018)	1 EV-Ready space per dwelling unit	3% EV-Ready	3% EV-Ready
						Commercial 5%-EV Ready, 15%- EV Capable, 0% Installed,
<u>Tucson</u>	AZ	Proposed	IECC Model Language (2021)	-	10%-EV Ready, 15% EV Capable, 0% EV Installed	Retail 5% Ready, 0% EV Capable, 5% EV Installed
			in a fin a			
<u>Denver</u>	СО	2020	IBC/IRC	1 EV-Ready space per dwelling unit	5% EV-Installed, 15% EV-Ready, 80% EV-Capable	5% EV-Installed, 10% EV-Ready, 10% EV-Capable
5 11 1		2022		50% of parking spaces	500/ 6 11 / 1 65 1510	500/ (1:
<u>Portland</u>	OR	2022	Ordinance	(min of 6 spaces) EV Ready	50% of parking spaces (min of 6 spaces) EV-Ready	50% of parking spaces (min of 6 spaces) EV-Ready
Seattle	WA	2019	Ordinance	1 FV Boody one on par dysalling unit	100% EV-Ready up to 6 space, 20% for parking lots with 7+ space	s 10% EV-Ready
<u>Seattle</u>	WA	2019	Ordinance	1 EV-Ready space per dwelling unit	100% EV-Ready up to 6 space, 20% for parking lots with 7+ space:	S 10% EV-Ready
Boulder	со	2020	IBC/IRC	1 EV-Ready space per dwelling unit	5% EV-Installed, 15% EV-Ready, 40% EV-Capable (25+ spaces)	5% EV-Installed, 10% EV-Ready, 10% EV-Capable
Boulder		2020	ibe/inc	124 heady space per dwelling diffe	370 EV Installed, 1370 EV Reddy, 4070 EV Capable (231 Spaces)	370 EV HIStalica, 1070 EV Heady, 1070 EV Capable
Madison	wı	2021	Ordinance	-	2% EV-Installed, 10% EV-Ready (increases by 10% every 5 years)	1% EV-Installed (increases by 1% every 5 years), 10% EV-Ready (increases by 10% every 5 years)
St. Louis	МО	2021	Ordinance	1 EV-Ready space per dwelling unit	2% EV-Installed, 5% EV-Ready (increases to 10% in 2025)	2% EV-Installed, 5% EV-Ready
<u>Chicago</u>	IL	2020	Ordinance	-	20% EV-Ready (5+ spaces)	20% EV-Ready (30+ spaces)
Salt Lake City	UT	Pending	Ordinance	-	20% EV-Capable	·
San Fransisco	CA	2017	IBC/IRC	1 EV-Ready space per dwelling unit	10% EV-Ready, Panel Capacity for 20%, Raceway for 100%	10% EV-Ready, Panel Capacity for 20%, Raceway for 100%
Fort Collins	CO	2022	IBC / IRC	1 EV-Capable space per dwelling unit	10% EV-Installed, 20% EV-Ready, 40% EV-Capable	5% EV-Installed, 15% EV-Ready, 20% EV-Capable

EV Infrastructure Cost Estimates



Requirements are for new construction or existing expansion thresholds in the UDC

EV Readiness Level	New Construction	Retrofit	Unit	Sources
Trenching	\$11 - \$19	\$100 - \$150	\$ / linear ft	afdc.energy.gov, wisercosts.com
Conduit	\$11 -	\$24	\$ / linear ft	
NEMA 14-50 Outlet	\$15 -	\$50	\$ / outlet	
Station	\$500 -	\$6,600	\$ / station	afdc.energy.gov, online.ogs.ny.gov
Permit	\$250	+ \$50 each adt'l	\$ / station	PDSD
Warranty & Network		\$6,750	\$ / project	tep
Signage, Striping, Concrete	\$500 -	\$2,500	\$ / project	futureenergy.com
Soft Costs	\$800 -	\$1,500	\$ / project	
Possible Electrical Upgrades				
Electrical Panel Upgrade	\$1,800	- \$2,500	\$ / project	afdc.energy.gov
Transformer Upgrade	\$10,000	- \$25,000	\$ / project	
Current Incentives (Rebates)				
TEP Workplace	\$4,50	00	\$ / station	www.tep.com/smart-ev-charging-program
TEP Multifamily and Non-Profit	\$6,00	00	\$ / station	www.tep.com/smart-ev-charging-program
Federal tax credit	\$30,0	000	\$ / project	afdc.energy.gov, irs.gov

City of Tempe – Methodology



- ADOT Registration Data
- Regional projections
- City of Tempe EV Installation Permitting History
- EV User Behavior
 - Multi-family
 - Office
 - Retail

Schedule and Next Steps



Activity	June	July	August	Sept.	Oct.	Nov.	Dec.	Jan.
Research								
Business Outreach								
Stakeholder Outreach								
Public Outreach								
Develop Draft Code Language								
Boards and Commissions								
Council Approval								

Questions?

Brianne Fisher

Brianne fisher@tempe.gov

Madalaine McConville madalaine mcconville@tempe.gov

MEMORANDUM

TO: Tempe Transportation Commission

FROM: Catherine Hollow, City Traffic Engineer, 480-350-8445

Ellie Volosin, Senior Civil Engineer, 480-350-8629

DATE: September 13, 2022

SUBJECT: Traffic items

ITEM #: 4 and 5



PURPOSE:

The purpose of this presentation is to provide information to the Transportation Commission on several traffic items as requested by the Commission.

RECOMMENDATION OR DIRECTION REQUESTED:

For information only

CITY COUNCIL STRATEGIC PRIORITY:

Under Safe and Secure Communities, the Council has adopted the following performance measure:

• 1.08 Achieve a reduction in the number of fatal and serious injury crashes to zero.

Under Quality of Life, the Council has adopted the following performance measure:

 3.26 Achieve a multimodal transportation system where residents can walk, bicycle or use public transit to meet basic daily, non-work needs.

BACKGROUND INFORMATION:

The City routinely reviews operations at various intersections. The Commission asked for information regarding Ash and University and the Rio Salado/Ash roundabout.

Also, new technologies are continually being introduced for transportation applications. The Commission asked if there was technology that would alert bicyclists as to when the traffic signal will change or any changes in crosswalk count downs.

UPDATES

- 1. Streetcar opened in May 2022. City staff and consultants continue to watch the intersections that streetcar travels through.
 - a). The roundabout at Rio Salado and Ash was constructed to accommodate the Streetcar through the previous T-intersection. Also, a roundabout reduces the number of conflict points at an intersection which in turn should reduce crashes. A review of crashes at this location indicates that in the year prior to Streetcar opening, there were two crashes. In the year following, there has been one crash.
 - b). At Ash and University, the Streetcar makes a left turn from the curb lane. The City gets comments about wait times at this intersection. Pavement markings on Ash indicate that vehicles are to turn right or left. There are also concerns that vehicles go straight through the intersection and create conflicts with other movements. The only marked through movement on Ash is for bicyclists (and pedestrians). The City is adding second turn arrows and ONLYs for both the approaches on Ash.

2. Traffic signals in the City of Tempe provide pedestrians indications for people in the crosswalk. The majority of the indications are pedestrian countdown signals which tell the pedestrians how much time they have to finish crossing a street. In many locations, the pedestrians have to push the button to get the walk sign. The countdown starts after the initial 5 to 7 seconds of walk, dependent on the size of the intersection.

Bicycle detection is ever changing. To assist bicyclists, Tempe started installing bike push buttons where needed on the mid-section/arterial intersections. In some locations, loop detection has been installed for bikes similar to vehicles. Vehicle detection has shifted to video detection technology. Improvements in video detection is making it possible to use it for bikes as well. It should be noted that there isn't a count-down provided for vehicles or bikes. Research on traffic safety outcomes from countdown timers for vehicles has reported mixed results.

Devices are available which provide indication to cyclists that they have been detected, which could help to reduce uncertainty. However, these devices would require significant changes to existing detection function and in some cases to roadway lane configurations.

FISCAL IMPACT or IMPACT TO CURRENT RESOURCES: as programmed

ATTACHMENTS:

Power Point

Ash/University Intersection & 1st/Ash/Rio Salado Roundabout Traffic Data Counts AND Crosswalk Signal Countdown & Signal Detection for Bicycles

Transportation Commission September 13, 2022



Agenda



1) Ash Avenue

Ash and Rio Salado Roundabout

Ash and University

2) Bike Detection

Current Detection System

New Technology to Consider

Ash and Rio Salado Roundabout





Ash and Rio Salado

Prior to 2020



Ash and Rio Salado

Today

Ash and Rio Salado Counts Feb. 2018

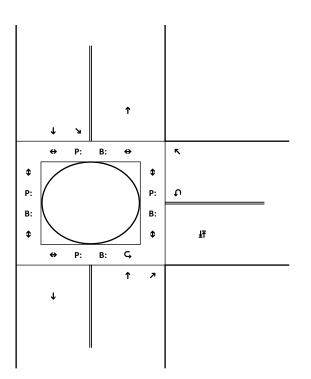


AM Peak Hour	346 5 177 275 ↑	PM Peak Hour	615 1 140 341 ↑	
11 ← 0 ⊅ 0 → 0 →	↔ P: 0 B: 1 ↔ ¢ P: 5 P: 5 B: 2 ⊕ B: 1 ⊕ ♦ P: 6 B: 2 ⊕		♦ P: 2 B: 1 ♦ \$\P\$: 24 P: 25 B: 2 B: 10 \$ \$\P\$: 17 B: 1 \$	 N 371 ← 1 ✓ 319 → 615
	↓ 0 49 120 313		\$\big \$\big \$\big \$\big \$\big \$\langle\$\big \$\dagger\$	

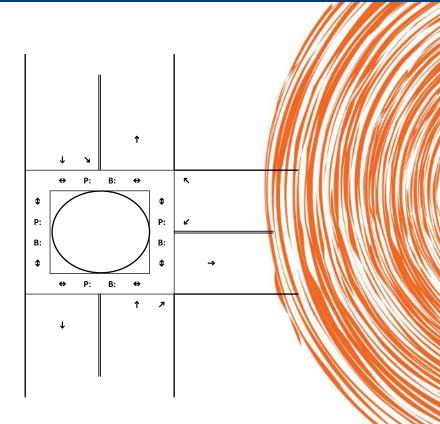
Ash and Rio Salado Counts Sept. 2022 *IF AVAILABLE



AM Peak Hour



PM Peak Hour



Ash and University





Ash and University

Ash and University Counts Sept. 2022 *IF AVAILABLE



		Ī						I								1					ĺ					1					
		477	•	275												140	•	244													
				2/5 Yı		Т										140 Ľ	1	341		Т						III	III				
			↔	P: 0	B: 1	↔		ĸ	297								0	P: 2	B: 1	0		ĸ	371	ı	П	Ш	1		Ш	141	III
←		•					•	-	6				383	←		•					•	←	1		Ш		Ш		Ш	Ш	
		P: 13					P: 5	L	136							P: 24					P: 25	L	319				W	WW		W	W
0	7	B: 2		7	2		B: 1							2	7	B: 2		'n	2		B: 10				III	\\\\	W	M	\mathbb{N}		\mathbb{N}
0	→	\$					•		→	395				4	→	\$					🕈		→	615	1/			\mathbb{N}		MV	$\langle \rangle$
0	7		↔	P: 6	B: 2	↔								0	7		0	P: 17	B: 1	↔					1	M	7//				
					۲.	1	7												۲,	1	7										
			1		49	0	120										1		242	0	270					///					
			136	i													319									11	W.				
																											1.				
																												III			
_	0	0		<pre></pre>	L' ↓ ⅓		L ↓	177 0 275 ↑	177 0 275 ↑	177 0 275	177 0 275 ↑	177 0 275 ↑	Peak Hour 177 0 275 ↑	Peak Hour 177 0 275 ↑	Peak Hour 177 0 275 ↑ 177 0 275 ↑ P: 13	Peak Hour 177 0 275 ↑	Peak Hour 177 0 275 ↑ ↑ 140 + P:0 B:1 + F 6 B:2 + F 6 B:2 + F 7 49 0 120 Peak Hour Peak Hour Peak Hour Peak Hour 140	Peak Hour Pe	Peak Hour 177 0 275 ↑	Peak Hour Pea	Peak Hour Peak Hour Peak Hour 177 0 275 297 140 0 341 ↑ **********************************	Peak Hour Peak Peak Hour Peak Peak Hour Peak Hour	Peak Hour Peak Hour	Peak Hour Peak Hour Peak	Peak Hour 177 0 275	Peak Hour 177 0 275 ↑	Peak Hour Peak Hour 177 0 275 ↑	Peak Hour Peak Hour 177 0 275 ↑ 140 0 341 ↑ 140 0 34	Peak Hour 177 0 275 ↑ ↑ 177 0 275 ↑ ↑ 180 0 341 ↑ 18	Peak Hour Peak Hour 177 0 275	Peak Hour 177 0 275

Recent Striping Changes at Ash and University

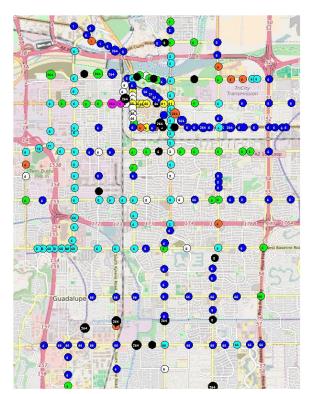
Tempe will make these changes on the south side, and Valley Metro will make similar changes on the north side.



Detection Systems in Tempe



- Most detection systems in North Tempe are video detection
 - In the image to the right, dark blue are loop detectors, and all other colors are video-based
- Most Video detection systems identify bikes in travel lanes the same as cars
 - There are some systems that can differentiate between bikes and cars
 - We are still evaluating those systems to see if they are reliable and if differentiation is helpful



Note that some systems have been changed singe the image was last updated

Existing Bike Detection



- If the bike is in a travel lane, the detectors should call the phase if only a bike is present.
- If the bike choses to stay close to the curb, they should still use the bike push button
- Note that there are some intersection in Tempe that have bike loops as well!



Bike Detection Upcoming Technology



- Bike detection indicators
 - Lets the cyclist know that they have been detected
 - Reduces confusion about detection at each intersection
 - Reduces the urge to run the red light
- Challenges:
 - Would require additional software and hardware to incorporate and maintain
 - Would need to be able to differentiate between bikes and cars at all locations deployed

 Example: Iteris SmartCycle Bike Indicator



Bike Detection Upcoming Technologies



- Red Light Countdown Lights
- Research shows mixed safety results
 - Some research claims this reduces red-light running
- No systems have been widely deployed in the United States
- Current research deployments suggest that these work best at pre-timed intersections
 - We currently do not have any pretimed intersections



Questions?

MEMORANDUM

TO: Tempe Transportation Commission

FROM: Shelly Seyler, Deputy Engineering & Transportation Director

DATE: September 13, 2022 **SUBJECT:** Future Agenda Items

ITEM #: 7

PURPOSE:

The Chair will request future agenda items from the Commission members.

RECOMMENDATION OR DIRECTION REQUESTED:

This item is for information only.

- October 11
 - Annual Report
 - o Grand Canal MUP
 - Public Involvement Process
 - Proposition 400E
- November 8
 - Annual Report
 - Transportation Survey Results
 - Smith Road Improvements Project
 - o General Plan 2050
- December 13
- January 10
 - Commission Business
 - Streetcar Update
 - North/South Rail Spur MUP
 - Transit Security Update FY 21/22
- February 14
 - ADA Transition Plan and recently completed ADA facilities
 - Speed reduction, compliance, and tickets issued near "35 mph only when lights flashing" devices
- March 14
- April 11
- May 9
- June 13
- July 11
- August 8
- September 12
- TBD: Bike Bait (once program resumes)
- TBD: Personal Delivery Devices
- TBD: Crime Prevention Through Environmental Design

