# Hayden Butte and Papago Preserves Management Plan

November 14, 2024





#### **Alex Jovanovic**

Parks and Recreation alexander\_jovanovic@tempe.gov 480-350-5811

#### **Shauna Warner**

Neighborhood Services shauna\_warner@tempe.gov 480-350-8883

#### Wayne Colebank

Logan Simpson wcolebank@logansimpson.com 602-625-5203

#### **John Southard**


Logan Simpson jsouthard@logansimpson.com 602-679-2358





### **Agenda**

- Welcome
- Purpose of a preserve
- Land Acknowledgement Statement
- Presentation (25 30 minutes)
  - Management Plan goal and objectives
  - Resource maps
  - Conservation sub-areas
  - Management actions/maintenance practices
  - Improvements to the preserves
  - Success criteria and implementation timelines
- Q&A





# Purpose of a Preserve (Ordinance No. 2002.22)

- Establish habitat, protect resources, and provide access.
- Maintain natural, pristine state for this and future generations.
- Limit facilities or improvements to those necessary for support of preserve activities.

(Resolution R2017.137)

 The ballot language to allow the Papago Preserve states:

The use is to "provide cultural, educational, and recreational opportunities designed to heighten appreciation and enjoyment of the natural Arizona desert environment."





### **Hayden Butte Preserve**

(Resolution R2002.43)

 The resolution establishing the Hayden Butte Preserve states:

The intent is "to protect and maintain the Preserve in its natural state with provisions for appropriate public access and use" and "preserve a conservation and open space resource," "maintain areas ... for natural habitat," and "provide public recreation opportunities."



# Land Acknowledgement

- We wish to acknowledge that Tempe is the homeland of the Native people who have inhabited this landscape since time immemorial.
- The landscape is sacred to the O'Odham and Piipaash and reflects cultural values that are central to their way of life and their self-definition.
- We accept the responsibility of stewarding those places and solemnly pledge to consider this commitment in every action.



### **Cultural Resources**

- Cultural investigations included:
- Class III Survey
- Tribal Outreach
  - Planning meetings with SRPMIC
- Traditional Cultural Property (TCP) Study
  - Visits to archaeological sites with tribal experts and elders
  - Interviews with tribal members and cultural experts









# **The Preserves**

### **Papago**

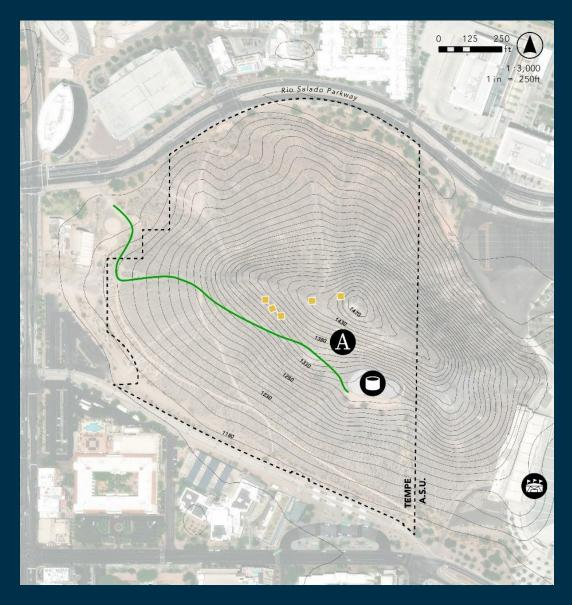
Includes Moeur Park and Evelyn Hallman Park

**Hayden Butte** 





# **Hayden Butte Preserve**



#### CONTEMPORARY FEATURES

Hayden Butte Preserve Management Plan

Preserve Boundary ----

Access Road / Main Trail -

Steel Water Tanks 🔘

ASU Sun Devil Stadium

Holiday Displays

ASU "A" A



# **Hayden Butte Preserve**



# TRAILS & TRAILHEADS Hayden Butte Preserve Management Plan Overlook Summit Stairs Unnamed Trails Proposed Trail/Trailhead

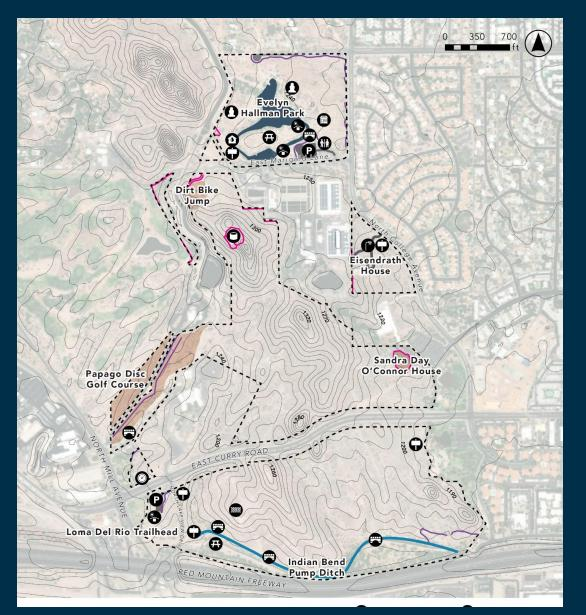


# **Hayden Butte Preserve**



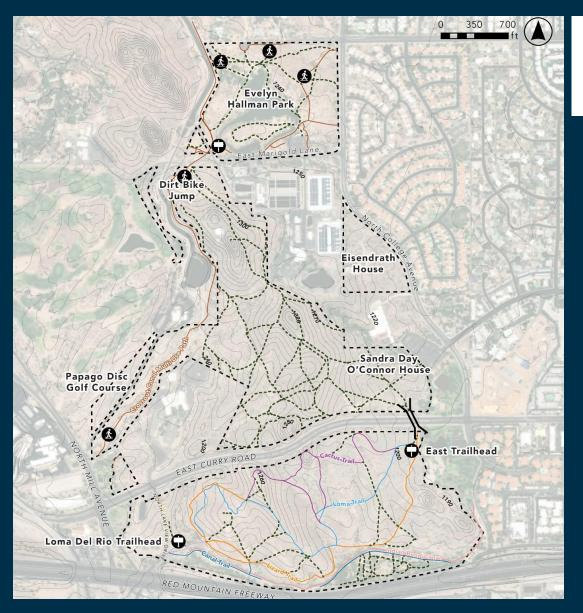






Bridge Ramada **CONTEMPORARY FEATURES** Restroom Day Use Area Papago Preserve Management Plan Structural Art Signage/Trailhead Preserve Boundary ---Electrical Box Utility Building ↓ Pole — Roads Loma Del Rio **○** Water Tank Pump House Path Light Parking Lot - Site Wall Gas Meter





**TRAILHEADS & TRAILS** 

Papago Preserve Management Plan

Preserve Boundary ---

Unnamed Trails ----

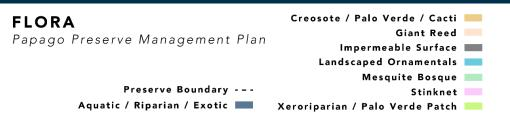
Sidewalks -

Trailhead 🔓

Underpass 🔀

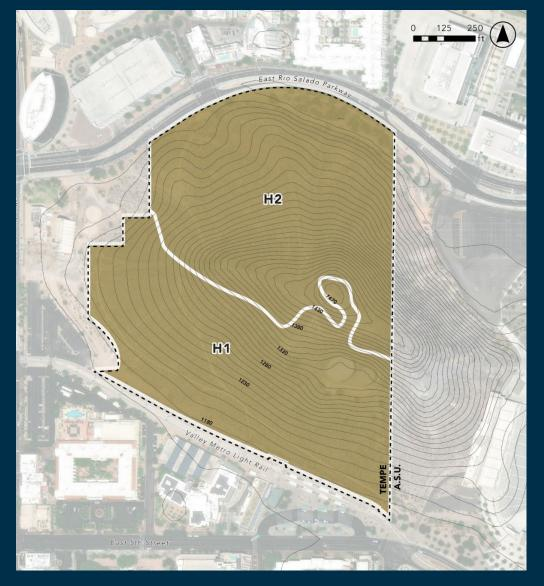


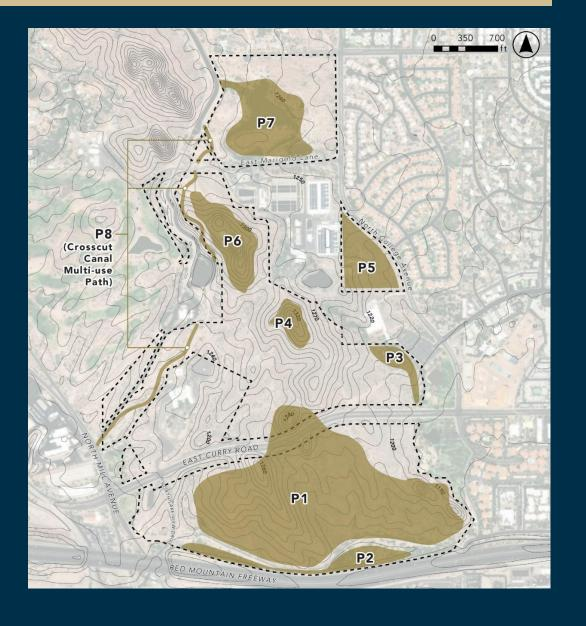






# **Conservation Sub-Areas**







### **Management Plan Goal**

To ensure the preserves are self-sustaining natural open spaces compatible with recreation and other necessary or appropriate uses while honoring the sites' natural resources, cultural heritage, and intrinsic value.

#### Conservation:

Prevention of wasteful use of a resource: preservation, protection, or restoration of the natural environment and of wildlife.









### **Management Plan Objectives**

- 1. Identify the significant natural, cultural, and infrastructure resources.
- 2. Institute effective practices and procedures for maintenance.
- 3. Define permitted temporary or permanent uses, activities, or features.
- 4. Establish sufficient resources to maintain the preserves.
- 5. Enter MOU as appropriate with SRPMIC to address cultural resources.



# **Management Plan Objectives**

- 6. Foster continuous input from SRPMIC on management and maintenance of the preserves.
- 7. Develop a recreation trails assessment and formal trails plan.
- 8. Develop an education program.
- 9. Focus on visitor safety and security via signage.
- 10. Elevate the preserves' identity/branding.





## **Management Plan Objectives**

- 11.Identify an organization with nearby facilities as preserves' headquarters.
- 12. Restore and augment disturbed preserves landscapes and habitats using native plants and by eradicating invasives.
- 13. Periodically assess MP goals, objectives, decisions, activities, and policies periodically so they can be adapted.
- 14. Continuously assess partnerships that would align with the planned goals and objectives.



### **Recommendations Process**

- Two Community Workshops attended by 25 persons
- Two Tempe Forum online surveys 467 responses
- Field investigations and consultation/meetings with SRPMIC
- User group meetings with Desert Conservation Commission
- Desert Conservation Commission presentation
- Historic Preservation Commission presentation
- Community Services Department
- Neighborhood Services Office



### Recommendations - Management

- Prepare MOU when appropriate
- Foster routine communication with SRPMIC
- Provide cultural sensitivity training to all design/planning/field personnel
- Initiate acceptable uses and activities guidelines
- Find "home base" for the preserves
- Develop education program
- Start trails plan
- Implement adaptive management





### Recommendations - Maintenance

- Assess City staffing needs
- Generate preserve-specific training and maintenance manual
- Protect petroglyphs
- Supervise volunteer projects and assess post-activity
- Replace dead or damaged native plants









### Recommendations - Maintenance

- Monitor trail and trailheads
- Check signage quarterly
- Monitor erosion periodically or after >0.25 " of rain



- Observe vegetation semi-annually for changes
- Monitor water tank embankment
- Study temporary uses/events and assess post-activity
- Monitor debris/litter/trash removal for schedule adjustments



### **Recommendations - Improvements**

#### **Both Preserves**

- Develop cohesive signage and wayfinding
- Address erosion control acute in Hayden Butte Preserve
- Prepare action plan for graffiti removal
- Utilize rock staining on new disturbance
- Material replacements weathered steel
- Establish/share etiquette guidelines
- Eradicate invasive species









### **Recommendations - Improvements**

### **Hayden Butte Preserve**

- Repair and upgrade access road and summit trail
- Stabilize overhanging rock and water tank slope
- Discontinue seasonal holiday displays
- Remove impromptu memorials
- Assess condition and future of the "A"











### **Recommendations - Improvements**

### **Papago Preserve**

- Consider removing dirt jumps area and locate elsewhere
- Consider prohibiting rock climbing and assess existing bolts
- Evaluate Loma del Rio Trailhead
- Prepare preservation plan for Loma del Rio ruins
- Evaluate Curry Road Pedestrian Underpass









# Success Criteria (example)

Management Plan Objectives	Priority (L,M,H)	Metric	Current Status	Success Criteria
8. Provide a user education program on environmental, cultural, recreation, and water-related topics.	Н	Improve user knowledge of the Preserves	Very limited signage or information online or in the field.	Installation of upgraded signage within 1 year.
10. Elevate the Preserves' identity/branding.	M	Increase public awareness	No action taken.	Develop a branding campaign within 2 years.



# **Funding and Partnerships**

- Partnerships to be identified
- Potential Grants:
  - Land and Water Conservation Fund
  - Arizona Department of Forestry and Fire Management
  - National Trust for Historic Preservation
  - National Endowment for the Humanities
  - Archaeological Institute of America
  - National Park Service





# We Need Your Input

- Recommendations
- Success Criteria
- Priorities


### **Next Steps**

- Draft Plan report December
- Desert Conservation Commission meeting February
- Historic Preservation Commission meeting January
- Workshop #4 (Presentation of MP) February
- Final MP report March
- Council Work Study April



# **How to Provide Your Thoughts**

Provide input
Nov. 14 – Dec. 5
at tempe.gov/Forum



# Questions?

