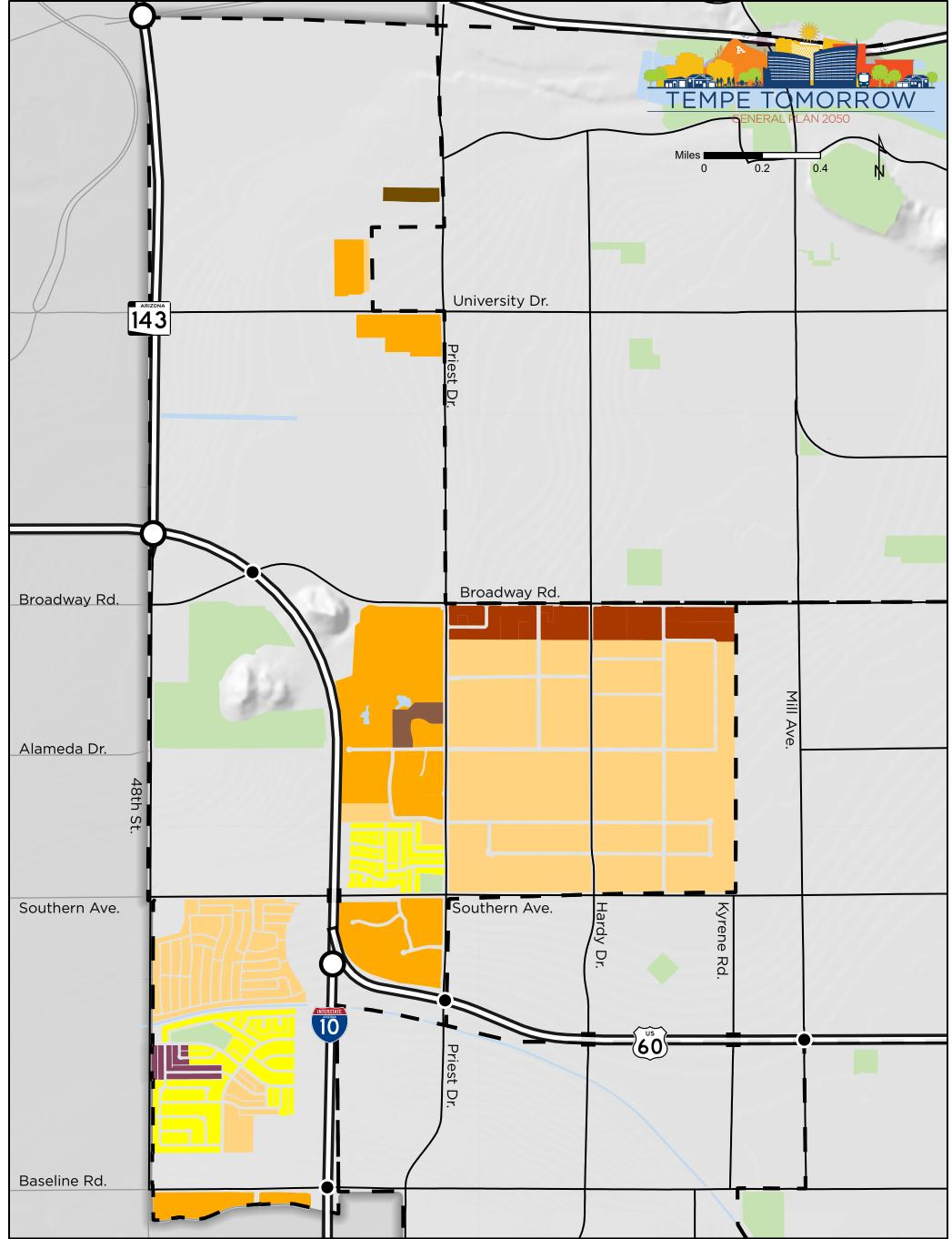


Date Exported: 6/1/2023 3:32 PM

DOUBLE BUTTE/NORTHWEST TEMPE CHARACTER AREA

Current Land Use, General Plan 2040

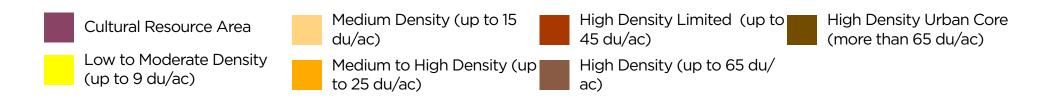


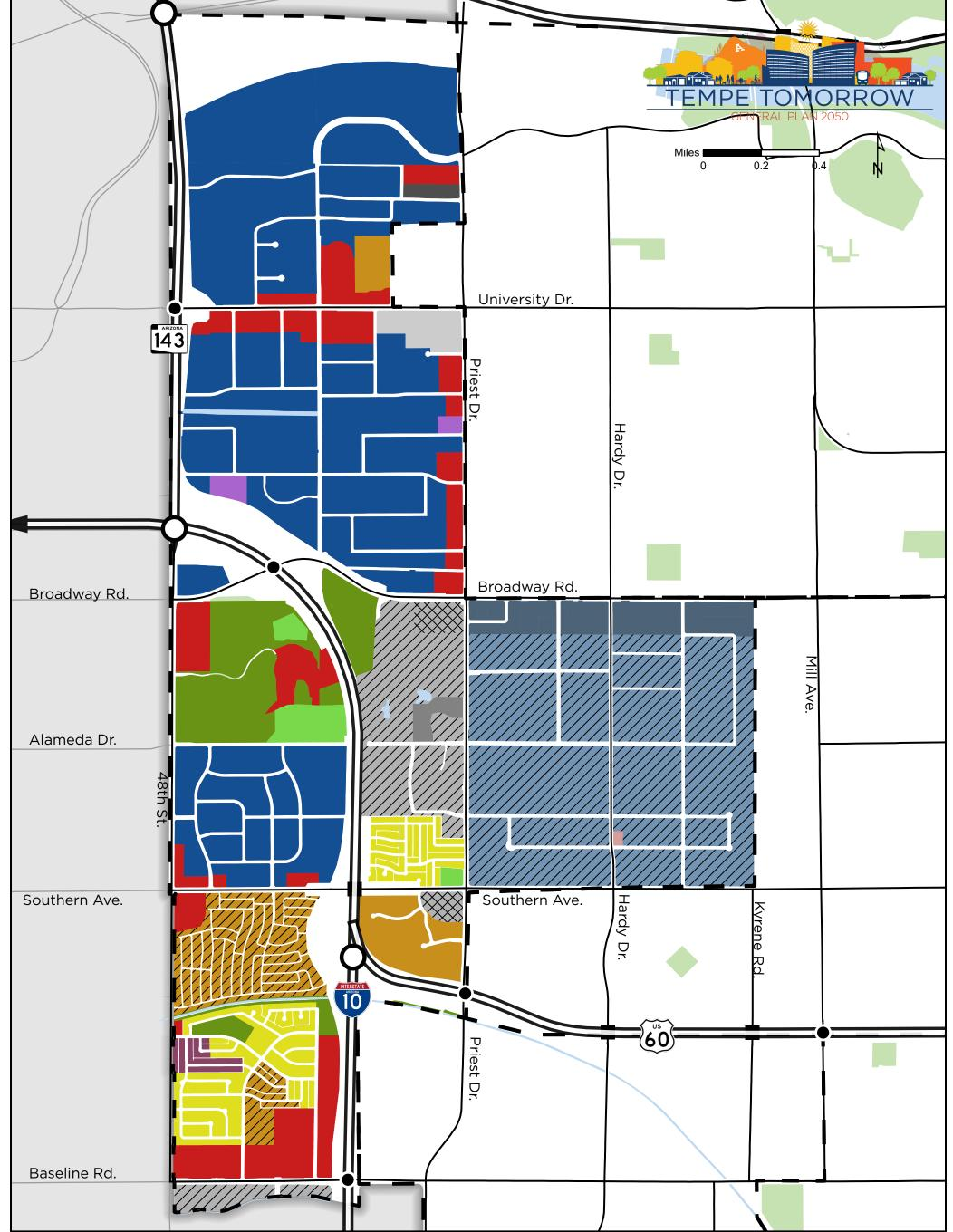


Date Exported: 6/1/2023 3:33 PM

DOUBLE BUTTE/NORTHWEST TEMPE CHARACTER AREA

Current Residential Density, General Plan 2040

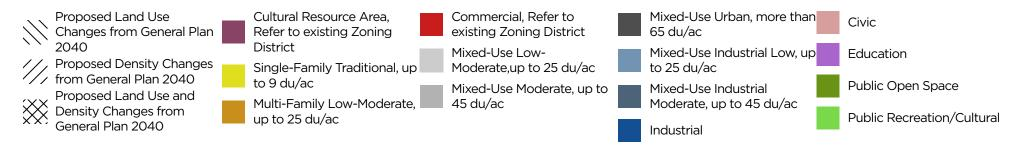




Date Exported: 7/17/2023 11:18 AM

DOUBLE BUTTE/NORTHWEST TEMPE CHARACTER AREA

Proposed Land Use and Residential Density, General Plan 2050



Land Use Designation	Description
Residential	
Cultural Resource	Residential area of cultural significance. Density limited to that allowed by zoning in 2003
Single-Family - Large Lot (<3 du/acre*)	Large lots for argiculture or ample open area. Size allows for casitas, recreation, etc.
Single-Family - Traditional (<9 du/acre*)	Typical, detached or sometimes attached single-family homes.
Multi-Family - Low-Moderate (<25 du/acre*)	Attached, multi-family either attached or stacked as part of a community. Share common areas.
Multi-Family - Moderate (<45 du/acre*)	Multi-story, multi-family residential. Accessible to nearby open space, transit and other amenities.
Mixed-Use	
Low-Moderate (<25 du/acre*)	Land for a combination of residential and commercial uses. Density limited to foster appropriate-sca
Moderate (<45 du/acre*)	Land for a combination of residential and commercial uses. Density limited to foster neighborhood s
High (<65 du/acre*)	Land for a combination of residential and commercial uses. Density limited to facilitate "village" or a
Urban (no density cap*)	Land for a combination of residential and commercial uses. Density unlimited, reserved for urban co
Industrial - Low (<25 du/acre*)	Land for a combination of residential, commercial and light industrial uses.
Industrial - Moderate (<45 du/acre*)	Land for a combination of residential, commercial and light industrial uses.
Industrial	Industrial uses such as research, manufacturing, and distribution. Office spaces also found here.
Commercial	Retail, services and medical uses.
Civic	Reflective of a land's use for municipal services as well as quasi-public or non-profit services.
Educational	Public primary, secondary or graduate education.
Open Space	Land publicly accessible and used for recreation, observation, social gatherings and/or preservation
Recreational/Cultural	Used for passive or active recreation or cultural activities, with infrastructure on site.

scaled neighborhood scale activity. od scale activity. or activity hub. core areas and activity hub.

on.

*du/acre = Dwelling Units per Acre